PINEVILLE METHODIST CEMETERY SURVEY: A SAMPLING OF SURVEY FORMS AND PHOTOGRAPHS

JUNE 2009



PINEVILLE STREET, BEATRICE, MONROE COUNTY, ALABAMA

Prepared For: The Alabama Historical Commission

Prepared By:

Jaime L. Destefano, MS Architectural Historian Environmental Corporation of America



ENVIRONMENTAL CORPORATION OF AMERICA

ENVIRONMENTAL | GEOTECHNICAL | WETLANDS | ECOLOGY | CULTURAL RESOURCES



I. Historic Cemetery Main Form

Historic Name: PINEVIlle Methodist Cemetery Common Name: PINEVIlle Methodist Cemetery
Address: North of Pincyille Street just east of intersection W/ Sigler-Cater Road
County: Monroe Proximity to Town: Within town limits Within 1 mile 1-5 miles 5 or more miles
Directions to cemetery from nearest town: From Beatrice. go east on Hwy 21 toward Anglistment
Turn left at Grant St + turn right at Pineville St. Travel about 1.4 miles to company on
Township/Range/Section: 9N - 9E - 16 Quadrangle Sheet (USGS) Beatrice
GPS Coordinates: Latitude 31°44'34.45" N Longitude 87° 10'35.49" W
Tax Map (if available): 51-10-05-16-0-000-004.000
Historic Atlas of Alabama: Volume 2, Cemetery Locations by County Number (available from AHC): 42-NE
Deed Reference (If known, provide deed information (volume, page, signing date) as to the ownership of the land from which the cemetery was
set aside.) Deed book E page 230 March 9, 1854
Contact Person: JCYTY Steele
Contact Address:
Email:
Person filling out form: Jaime Destefano Date: (e12-7/09)
Complete all sections; write N/A if a section does not apply 1. Dates of burials: OldestMost recent:Most recent:
🗌 Prison 🔀 Religious 🔲 Other:
9. <u>Condition (all that apply)</u> :
Maintained Partially maintained Neglected/Forgotten
Trash/Dumping Ground Evidence of vandalism
Other:
10. <u>Size</u> : City Lot Less than Lacre 🔀 Lto 10 acres 10 to 50 acres More than 50 acres
II. <u>Setting</u> : 🗙 Rural-Undisturbed 🔄 Rural-Developed 🔄 Small town 🔄 Urban 🔂 Suburban
12. <u>Perimeter:</u> [] Fence (type:) [] Wall [X Vegetation K Road(s) [] Vacant Land
Buildings Other:

13. Evidence	of Segregation or Grou	<u>ping by</u> :		
🗌 Race	🗌 Religion 🛛 🗙 F	amily 🔲 Military 🔲 Oc	cupation 🗌 Fraternal o	rganization 🗌 Socio-economics
🗌 Geno	ler 🗌 None 🗍	Other:		
14. <u>Orientat</u>	ion of Graves:			
🕅 East-	West 🗌 North-South	n 🔲 Toward central monum	ent 🔲 Toward a river	Toward road
📋 Othe	er:			•
15. <u>Marker</u>	Types (check all that app	<u>y)</u> :		
🔲 abov	e-ground tomb	🗙 box tomb	🔄 column	🗌 comb grave
🔀 соріг	ng/curbing/cradles	🔀 foot stone	🔀 headstone	Edger stone
🖌 📈 obeli	sk .	🔲 rock cairn	🗙 statuary	🔀 tablet stone
Oth	er:	·····	-	• • • • • • • • • • • • • • • • • • •
16. <u>Veteran</u>	s Gravestones:			
Ameri	can Revolŭtionary War	[]War of 1812 []Civi]	War (Union) 🛛 🕅 🕅 Kar	r (Confederate);
Spanis	h American War	□World War I □Wor	ld War II 🛛 🗍 Korean V	War Vietnam War
Opera	tion Desert Storm	Deration Enduring Freedom	Operation Iraqi Freedom	Other:
17. <u>Marker</u>	Designs (check all that ap	oply):		
🗌 All-s	eeing Eye	Anchor	🔲 Angel	🔀 Bible
Cros	55	Draped Urn	Hand reaching down	Hand with finger point up
X Hear		Lamb	Masonic	🗌 Menorah
/ Slee	oing Child	Star/ Star of David	Weeping Willow	🔀 Flower Motifs
🗙 Oth	er: draped, da	Ne, Crown		
18. <u>Grave A</u>			:	
beds	teads	bottles	ceramic objects	Clocks
🗌 dolls	/toys	X flowers/plastic flowers	flower pots/vases	🗌 jars
🗌 lamp	s	🗌 light bulbs	marbles	imedicine bottles
🗌 pinv	/heels	milk jugs/plastic bottles	plates	🔲 sea shells
🗌 none	5	[other:		
19. <u>Associa</u>	ted Historic Buildings/Co	mmunities/Neighborhoods:	ineville Histor	ic District
	<u>pe Features</u> :		•••	
casu	al and unplanned	designed plantings	designed drives and v	valks
🗌 desi	gned fencing and walls	informal/ picturesque	terracing/contouring	
othe	er:		- 1	
21. <u>Ornam</u>	<u>ental Plantings/Historic V</u>	egetation:		
	nal Descriptions:			

I. Historic Cemetery Main Survey Form-Page 2



468 S. Perry Street Montgomery, Alabama 36130-0900 Voice: (334)242-3184 Fax: (334)262-1083 www.preserveala.org

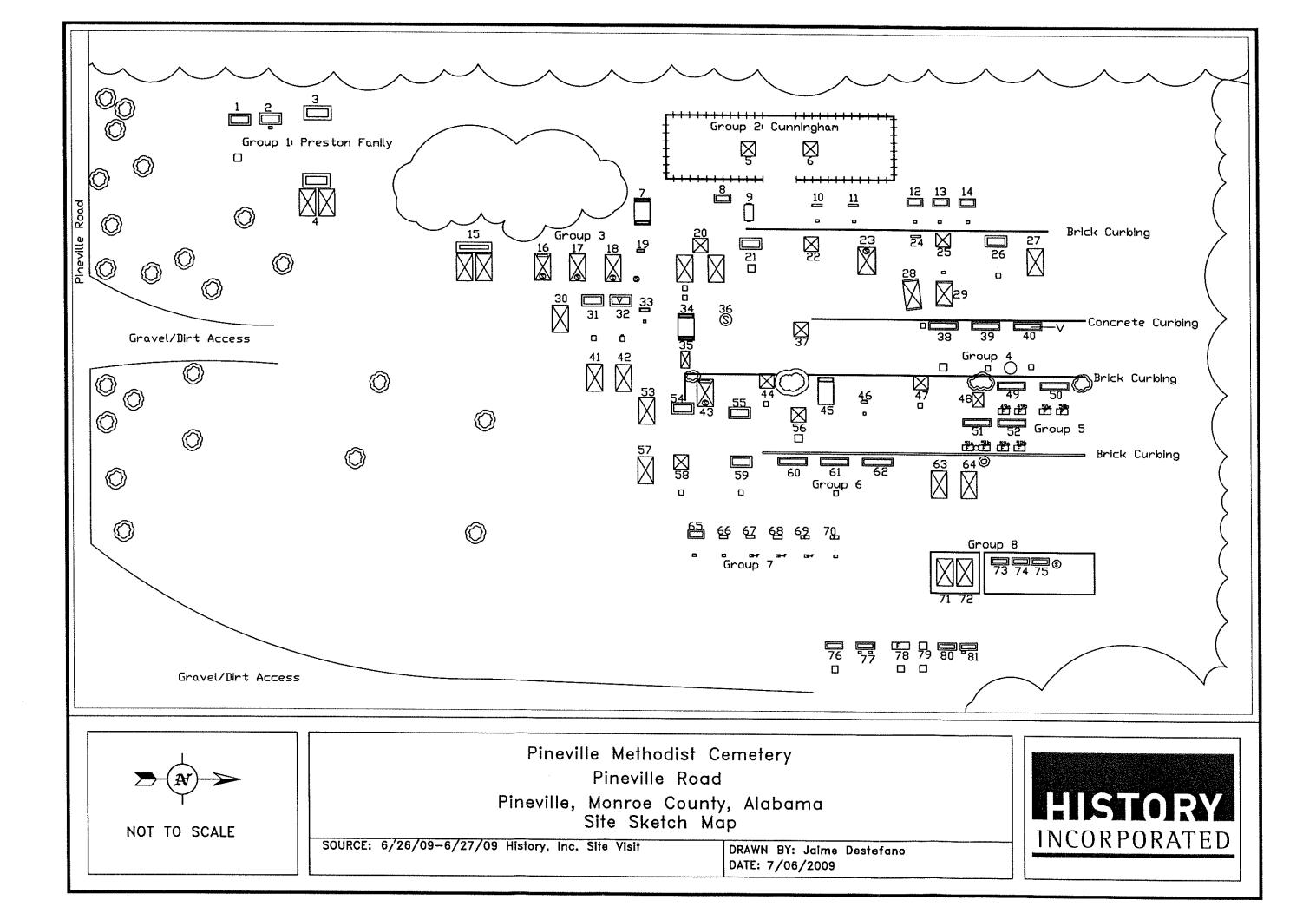
2. Historic Cemetery Map Form

Name of Cemetery: PLACVINE	Melhodist Cimeteri	
Map of		

<u>Map Option 1</u>: Sketch a map of the cemetery. This can be a general overview map OR a detailed map of every burial. Label roads and other features. Draw an arrow indicating north. See reverse side for the most popular symbols if drawing each individual burial.

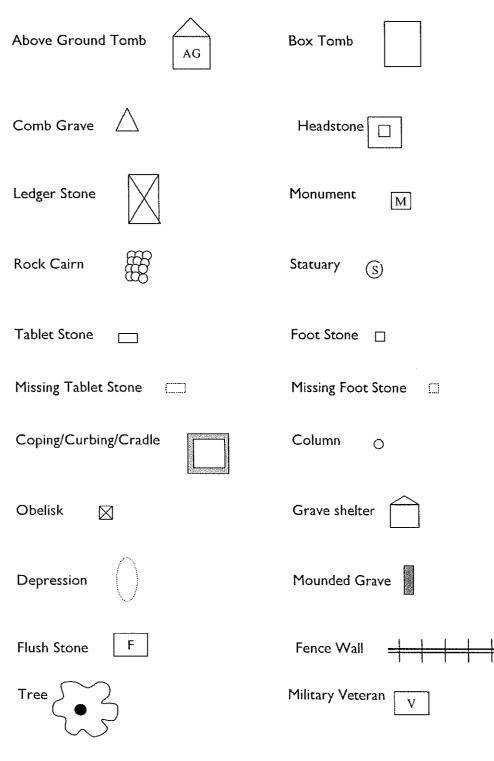
Map Option 2: Attach a portion of a county map, USGS map, or other map with the precise location of the cemetery clearly marked.

Micherson Ra
······································
······································
······································
· · · · · · · · · · · · · · · · · · ·
· · · · · · · · · · · · · · · · · · ·
Processing concress
Dept
May se
······································
· · · · · · · · · · · · · · · · · · ·
······································
See next page. for map 2 - sketch map of markers
\cup



2. Historic Cemetery Map Survey Form—Page 2

The following are a list of symbols for the most popular marker types. If you must create a new symbol, please create a key with the symbol and what it represents.





468 S. Perry Street Montgomery, Alabama 36130-0900 Voice: (334)242-3184 Fax: (334)262-1083 www.preserveala.org

Historic Significance Comptony Survey Form

5. Thistoric Significance Cemetery Survey Form			
Name of Cemetery: PINEVILLE MY	modest Cemetery		
HISTORICAL BACKGROUND			
I. The cemetery derives its importance	from: (check all that apply)		
🕅 Important Person(s) buried on sit	e 🔲 Stone Carver	Monument Manufacturer	
Landscape Designer/Architect	🔀 Military Significance	🛄 Unique Burial Practices	
🕱 Unique Grave Markers	Historical Event	Significant Broad Pattern in History	
🙀 Significant Church	Significant Community	🔀 Significant Family	
2. In a narrative statement, provide a brief	ef history of the cemetery. Incl	ide any biographical/genealogical information about persons	
		. Attach additional sheets/documentation if necessary.	
Burial listings will be accepted. The Pi	ne ville Methodist Cen	petry is one of the earliest surviving	
complexies in Monroe Co.	orty. The earliest	interment 15 a 2-year old boy, Willia.	
L. Stallworth , in 1843. H	e is the son of L	1. P. Stallworth, one of the early	
Settlers + prominent	land owners in	Aneville. It was not until 1865 whe	
burials braan to co	-sistently occor.	This coincides with the March 9,	
1854 land convergance	from Samuel I	subose to a group of trustees	
to construct a be	Juse of worship	for the members of the Episcopa	
Methodist church	South. Trustees	s included tames Burgess James	
M. Harrington, Willie	im B. Preston A.	C.Ramsey, + Dunlan Mckenzie; all	
Carly Statistics Pin	-une + formar	S of the Pineville Methodist Church.	
(Dred book & page 2	365	a still the state state models (chorch.	
A number of ea	ing settlers, prom	ment land owners + families, and	
Confederate army v	eterans rest in	the Pineville Methodist Umetery.	
of the early st sett.	(rs to Pineville,1	Jark Parker Stallworth, Rebella William	

Preston, Richard Dickinson, among others are buried in the Pineville Methodist Cometery- Prominent families include Preston, stallworth, 3. Dates of Significance (first burial, burial of significant person/family, date of last burial, etc):

1843; 1865-1998

Despite the destruction of the chorch in 1910, Internments in the comptery remained strade through the 1980. Since this time, the number of internments stradily declined on F 4. Bibliographical Sources: the MOST recent burian 1998. 4. Bibliographical Sources:

Monroe County Heritage Museum, Dimentille Folder Monroe County Probate Office



468 S. Perry Street Montgomery, Alabama 36130-0900 Voice: (334)242-3184 Fax: (334)262-1083 www.preserveala.org


3. Historic Significance Cemetery Survey Form

Name of Cemetery: Pineville Mut modist Connetery				
HISTORICAL BACKGROUND				
I. <u>The cemetery derives its importance from</u> : (check all that apply)				
Important Person(s) buried on site Stone Carver Information Monument Manufacturer				
🗌 Landscape Designer/Architect 👔 🔲 Military Significance 👘 Unique Burial Practices				
Unique Grave Markers Historical Event Significant Broad Pattern in History				
Significant Church Significant Community Significant Family				
2. In a narrative statement, provide a brief history of the cemetery. Include any biographical/genealogical information about persons				
buried there or any relevant history on a church, community, etc. nearby. Attach additional sheets/documentation if necessary.				
Burial listings will be accepted. ((orthowed)				
Harrington, and Steele. Two Confederate Army veterans are buried				
In the Pineville Methodist Cemetery: 1st Lieutenant John Burns of				
the 5th Alabama Infantry, and Private Robert L. Stallworth of the 8th				
Alabama Cavally and Bradford & Scouts.				
The cemetery is one of the few surviving resources of the historic				
Community of Pineville. Not only is it closely tied to one of the				
Countres earliest Hethodist Churches, those that were buried in the				
competent have contributed to the development of the Pineville commu				
and, later, to the rearby town of Beatrice. The burials span der CAHCAL periods of American & Southern history, including the				
Chilles periods of American & Couthern history, including the				
HIHADYMM PERIDA, UNI WAR REMONSTRUCTION PROPERTY				
Depression, World Wars, etc.				

3. Dates of Significance (first burial, burial of significant person/family, date of last burial, etc):

4. Bibliographical Sources:









5. Historic Cemetery Group Form

Fill out a group form for every visually distinct grouping of graves in the cemetery (i.e. family plot, military/religious/ethnic section)

Nar	ne of Cemetery: <u>PIRUILE</u>	Methodist Cemy	<u>Arra</u> Group Nur	nber: \		
Nar	ne of Person filling out form:	um Destrfans	Date:	Jun 2/4, 2029		
PHYSICAL DESCRIPTION						
1.	. Burials Grouped by:					
	🗌 Race 🔲 Religion 🏹 Fa	umily 🔲 Military 📋 Occ	upation 📋 Fraternal Organizati	ion 🔲 Socio-economics		
	Other:					
2.	Grouping Indicated by: Curbi	ng 🔲 Fence 🗌 Distinctive	Markers 🕅 Other: Set and	+form rest of comoteny		
3.	Enclosure Description: N/A	<u>\</u>	,			
4.	Marker Types:					
	above-ground tomb	🔲 box tomb	🗌 column	comb grave		
	coping/curbing/cradles	oot stone	[]headstone	Iedger stone		
	🗌 obelisk	[] rock cairn	statuary	tablet stone		
	other:					
5.	<u>Marker Materials:</u>					
	🕅 brick	Concrete	🗍 field stone	🔲 granite		
	🗌 limestone	🛃 marble	pottery	🔀 sandstone		
	slate	🔲 white bronze (zinc)	🗌 wood	wrought/cast iron		
	🗍 other:		A			
6.	<u>Marker Designs:</u>			•		
	All-seeing Eye	Anchor	🗌 Angel	🛄 Bible		
	Cross	Draped Urn	Hand reaching down			
	Hand w/finger pointed up	🗌 Heart	🗌 Lamb	Masonic		
	🗌 Menorah	Sleeping Child	Star/ Star of David	🗌 Weeping Willow		
	Other: OULCON	s, surguific		No		
7.	Grave Articles:					
	🔄 bedsteads	bottles	ceramic objects	docks		
	🔄 dolls/toys	flowers/plastic flowers	flower pots/vases	🔲 jars		
	🔲 lamps	🔲 light bulbs	marbles	medicine bottles		
	pinwheels	milk jugs/plastic bottles	🗌 plates	🗌 sea shells		
	None None	other:	n	P 4		
8.	Placement of Articles: N/A					
9. <u>Ornamental Plantings/Historic Vegetation</u> : <u>N/A</u>						
Ad	ditional Description:					

Historic Cemetery Group Survey Form-Page 2

Sketch a map of the visually distinct grouping of burials. Label roads and other features. Draw an arrow indicating north. See back of Map Form for the most popular symbols.

		Wac	B.	\rightarrow N
	· · · · · · · · · · · · · · ·	· · · · · · · · · · · · · · · · · ·	· · · · · · · · · · · · · · · · · · ·	· · · · · · · · · · · · · · · · · · ·
	\mathcal{O}			Presten Family
	9	· · · · · · · · · · · · · · · · · · ·	· · · · · · · · · · · · · · · · · · ·	· · · · · · · · · · · · · · · · · · ·
		· · · · · · · · · · · · · · · · · · ·		· · · · · · · · · · · · · · · · · · ·
	· · · · · · · · · · · · · · · · · · ·	· · · · · · · · · · · · · · · · · · ·		· · · · · · · · · · · · · · · · · · ·
		· · · · · · · · · · · · · · · · · · ·		· · · · · · · · · · · · · · · · · · ·
		· · · · · · · · · · · · · · · · · · ·	Щ	· · · · · · · · · · · · · · · · · · ·
A	· · · · · · · · · · · · · ·	· · · · · · · · · · · · · · · · · · ·	· · · · · · · · · · · · · · · · · · ·	· · · · · · · · · · · · · · · · · · ·
RDF	· · · · · · · · · · · · ·	· · · · · · · · · · · · · · · · · · ·	· · · · · · · · · · · · · · · · · · ·	· · · · · · · · · · · · · · · · · · ·
	· · · · · · · · · · · · · ·	· · · · · · · · · · · · · · · · · · ·	· · · · · · · · · · · · · · · · · · ·	· · · · · · · · · · · · · · · · · · ·
				· · · · · · · · · · · · · · · · · · ·
	· · · · · · · · · · · · ·	• • • • • • • • • • • • • • •	· · · · · · · · · · · · · · · · · · ·	· · · · · · · · · · · · · · · · · · ·
	· · · · · · · · · · · · ·	· · · · · · · · · · · · · · · · · · ·	· • • • • • • • • • • • • • • • • • • •	• • • • • • • • • • • • • • • • • • •
	••••••••••••••••••••••••••••••••••••••	· · · · · · · · · · · · · · ·		· · · · · · · · · · · · · · · · · · ·





ALABAMA HISTORICAL

COMMISSION The State Historic Preservation Office 468 S. Perry Street Montgomery, Alabama 36130-0900 Voice: (334)242-3184 Fax: (334)262-1083 www.preserveala.org

4. Historic Cemetery Object Form

Fill out one object form for each burial in the cemetery OR fill out a few forms for significant grave markers.

Name of Cemetery: <u>Pine Vill</u> Date: <u> 0 26 09</u>	e Methodist Comptery	Object Number: <u>00</u>
Head of Object:	Body of Object:	Foot/Base of Object:
I. Type of object at head:	7. <u>Type of object at body</u> :	
Column	above-ground tomb	13. <u>Type of object at foot/base</u> :
X headstone		base
		🔲 column
🗌 obelisk	comb grave	🔀 foot stone
statuary	Cradle	obelisk
🔲 tablet stone	ledger stone	statuary
none none	X none	none
other:	other:	other:
2. <u>Materials</u> :	8. <u>Materials</u> :	14 Manufala
☐ brick	brick	14. <u>Materials</u> :
		D brick
		concrete
ield stone	field stone	field stone
granite	🔄 granite	granite
🔀 limestone	limestone	limestone
🔀 marble	marble	🕅 marble
pottery	pottery	pottery
white bronze (zinc)	white bronze (zinc)	
		white bronze (zinc)
wrought/cast iron		wood
	wrought/cast iron	wrought/cast iron
[_] other:	other:	other:
3. <u>Condition</u> :	9. <u>Condition:</u>	15. <u>Condition:</u>
🔲 sound	sound	sound
🔲 chipped	chipped	C chipped
🕅 cracked/broken	Cracked/broken	C cracked/broken
crumbled/eroded	crumbled/eroded	4 marcal
T tilted	tilted	Crumbled/eroded
☐ fallen		📉 tilted
	fallen	🛄 fallen
plant growth	plant growth	plant growth
other:	🔲 other:	\Box other: <u>MOSS</u>
4. Measurements:	10. <u>Measurement:</u>	16. <u>Measurement:</u>
Height 42"	Height	Height
Width Ə 9'' Depth Q ''	Width	Width $4''2''$
Depth QU	Width	
Coput(X	Depth	Depth <u>Stan</u>
5. Previous Repairs to Object:	11. Previous Repairs to Object:	17. Previous Repairs to Object:
repairs made with cement	repairs made with cement	repairs made with cement
exterior iron bars added	exterior iron bars added	exterior iron bars added
Anone		
other:	other:	
		🗌 other:
For Official Use Only		

AHC Cemetery Number: _____ Not for Publication

Head of Object: 6. Inscription: Condition of text: mint clear, but worn mostly legible traces only illegible/destroyed underground	Body of (12. Inscript Condition of mint Clear, bu mostly l traces of illegibles undergr	ion: of text: ut worn legible only (destroyed	Foot of Object: 18. Inscription: Condition of text: mint clear, but worn mostly legible traces only illegible/destroyed underground
<u>Transcribe all Text::</u> (Exactly as it appears on marker)	<u>Transcribe</u> (Exactly as	<u>all Text::</u> it appears on marker)	<u>Transcribe all Text:</u> (Exactly as it appears on marker)
Rebecca Ann Williams Wife of W.B. Preston	N	A	R.AW.
Born Aug. 2, 1821 Died Aug. 24, 1890			
ar Mother thouart gone ut not forgotten			
Additional Description			
19. <u>Signature of Stone Carvers/Marker i</u>	<u> Manufacturer (Spe</u>	cify name, town if available):	NIA
Heart Lamb	or d Urn Star of David 954	 Angel Hand reaching down Masonic Weeping Willow 	☐ Bible ☐ Hand with finger point up ☐ Menorah
🗌 lamps 📃 light b	rs/plastic flowers ulbs bottles	 ceramic objects flower pots/vases marbles plates 	 clocks jars medicine bottles sea shells
22. Placement of Articles: N/	Δ	·····	
23. Additional Information/Description: Pic available			





ALABAMA HISTORICAL

COMMISSION

The State Historic Preservation Office

468 S. Perry Street Montgomery, Alabama 36130-0900 Voice: (334)242-3184 Fax: (334)262-1083 www.preserveala.org

4. Historic Cemetery Object Form

Fill out one object form for each burial in the cemetery OR fill out a few forms for significant grave markers.

Name of Cemetery: <u>Directille Methodist Church</u> Object Number: Date: 1120104 Head of Object: Body of Object: Foot/Base of Object: 1. Type of object at head: 7. Type of object at body: 13. Type of object at foot/base: Column above-ground tomb base A headstone box tomb column obelisk comb grave foot stone statuary 🗌 cradle obelisk tablet stone ledger stone statuary] 🗌 none X_none none other: other: 🗍 other: 2. Materials: 8. Materials: 14. Materials: D brick brick brick concrete concrete 🗌 concrete field stone field stone 🗌 field stone 🗌 granite granite [] granite [] limestone limestone limestone ∑ marble 1 pottery ___ marble 🖉 marble pottery pottery white bronze (zinc) white bronze (zinc) white bronze (zinc) wood wrought/cast iron boow 🗌 boow 🗍 wrought/cast iron wrought/cast iron other: other: ____ other: _____ 3. Condition: 9. <u>Condition:</u> 15. Condition: Sound sound sound Chipped C chipped chipped cracked/broken cracked/broken cracked/broken crumbled/eroded crumbled/eroded crumbled/eroded 📈 tilted tilted 🔲 tilted fallen 🗍 fallen 🛛 fallen] plant growth plant growth plant growth other: <u>mp5</u> amusik 🗌 other: other: moved to have of head × 10% 4. Measurements: 10. Measurement: 16. Measurement: Height _21'' Height ____ Height 1312" Width 73/4" Width ____ Width 41 Depth 2" Depth Depth _____/'Z'' 5. Previous Repairs to Object: 11. Previous Repairs to Object: 17. Previous Repairs to Object: repairs made with cement repairs made with cement repairs made with cement exterior iron bars added exterior iron bars added exterior iron bars added 🔀 попе none 🔀 none other: 🗍 other: _ other: ____ For Official Use Only

AHC Cemetery Number: _______ _____Not for Publication

.

Head of Object: 6. <u>Inscription:</u> Condition of text: mint clear, but worn X mostly legible traces only illegible/destroyed underground	Body of Object: 12. Inscription: Condition of text: mint clear, but worn mostly legible traces only illegible/destroyed underground	Foot of Object: 18. Inscription: Condition of text: mint clear, but worn mostly legible traces only illegible/destroyed underground
<u>Transcribe all Text:</u> (Exactly as it appears on marker)	<u>Transcribe all Text::</u> (Exactly as it appears on marker)	<u>Transcribe all Text:</u> (Exactly as it appears on marker)
William B. Preston Apr 24, 1884 Dot 11, 1884	N/A	W.B.P.
Det II i 1884 (Sleeping), Jesus		
Additional Description	1	
	anufacturer (Specify name, town if available):	N/A
20. <u>Marker Designs</u> All-seeing Eye Anchor Cross Draped Heart Lamb Sleeping Child Star/ St Y Other: Actual Could		 Bible Hand with finger point up Menorah
21. Grave Articles: bedsteads bottles dolls/toys flowers lamps light but pinwheels plastic none others	s/plastic flowers [] flower pots/vases Ilbs [] marbles	 clocks jars medicine bottles sea shells
22. Placement of Articles:	A	
23. Additional Information/Description:		



ALABAMA HISTORICAL

COMMISSION The State Historic Preservation Office 468 S. Perry Street Montgomery, Alabama 36130-0900 Voice: (334)242-31 84 Fax: (334)262-1083 www.preserveala.org

4. Historic Cemetery Object Form

Fill out one object form for each burial in the cemetery OR fill out a few forms for significant grave markers.

Name of Cemetery:	(Melhodisi Cometery	Object Number: 003
Date: Lofalo 109	,	
Head of Object:	Body of Object:	Foot/Base of Object:
 Type of object at head: 	7. Type of object at body:	13. Type of object at foot/base:
🔲 column	above-ground tomb	Dase
🔀 headstone	box tomb	Column
obelisk	comb grave	foot stone
statuary	Cradle	obelisk
T tablet stone	ledger stone	A
none	Anone	statuary
	other:	Anone
	Other,	other:
2. <u>Materials</u> :	8. <u>Materials</u> :	14. <u>Materials</u> :
🖾 brick	🔲 brick	Drick
🔽 concrete	Concrete	
🗍 field stone	🗍 field stone	field stone
granite	granite	granite
		limestone
marble	marble	h
pottery		marble
white bronze (zinc)	pottery	pottery
	white bronze (zinc)	🔲 white bronze (zinc)
wood , ,	wood	🔲 wood
wrought/cast iron	wrought/cast iron	wrought/cast iron
other:	other:	other:
3. <u>Condition</u> :	9. Condition:	15. <u>Condition:</u>
🕅 sound	[] sound	sound
C chipped	Chipped	
Cracked/broken	Cracked/broken	
		cracked/broken
	crumbled/eroded	crumbled/eroded
☐ fallen	Lilted	tilted
	fallen	🔲 fallen
🔀 plant growth	plant growth	plant growth
other:	🗌 other:	other:
4. Measurements:	10. <u>Measurement:</u>	16. Measurement:
Height $4D'(2)$	Height	
Width 3/a"	Width	Height
Width 3/a" Depth 2"	Width Depth	Width
	Deptit	Depth
5. Previous Repairs to Object:	11. Previous Repairs to Object:	17. Previous Repairs to Object:
repairs made with cement	repairs made with cement	repairs made with cement
exterior iron bars added	exterior iron bars added	exterior iron bars added
🕅 none		
other:	other:	
		[]] other:
For Official Use Only		

AHC Cemetery Number:

____ Not for Publication

Head of Object: 6. <u>Inscription:</u> Condition of text: mint clear, but worn mostly legible traces only illegible/destroyed underground	Body of Object: 12. Inscription: Condition of text: mint clear, but worn mostly legible traces only illegible/destroyed underground	Foot of Object: 18. <u>Inscription</u> : Condition of text: mint clear, but worn mostly legible traces only illegible/destroyed underground		
<u>Transcribe all Text::</u> (Exactly as it appears on marker) PRESTDN	<u>Transcribe all Text::</u> (Exactly as it appears on marker)	<u>Transcribe all Text:</u> (Exactly as it appears on marker)		
[MOTFEE] [FATFER]				
EMMA A. JOHN W.				
1857 1921 1855 1939				
JEAR PARENTS THOUGH WE MISS	YOU MUCH			
WE KNOW YOU REST WITH GO				
Back of headstone:	_			
PRESTON				
Additional Description				
19. <u>Signature of Stone Carvers/Marker Manufacturer (Specify name, town if available):</u>				
20. <u>Marker Designs</u> All-seeing Eye Ancho Cross Drape Heart Lamb Sleeping Child Star/ S Other: <u>Aecoc Attyr</u>	d Urn Hand reaching down Masonic tar of David Weeping Willow	 □ Bible □ Hand with finger point up □ Menorah ↓ Q < G < C < C 		
🔲 lamps 📃 light b	s/plastic flowers [] flower pots/vases ulbs [] marbles bottles [] plates	☐ clocks ☐ jars ☐ medicine bottles ☐ sea shells		
22. <u>Placement of Articles</u> : N	(A			
23. Additional Information/Description:	a and see a second second	,		
	Some brick work remains surrounding the base			
the selection of the missing				



ALABAMA HISTORICAL

COMMISSION The State Historic Preservation Office 468 S. Perry Street Montgomery, Alabama 36130-0900 Voice: (334)242-3184 Fax: (334)262-1083 www.preserveala.org

4. Historic Cemetery Object Form

Fill out one object form for each burial in the cemetery OR fill out a few forms for significant grave markers.

Name of Cemetery: <u>Pipe, AUL F</u> Date: <u>1913-0109</u>	Object Number:	
Head of Object:	Body of Object:	Foot/Base of Object:
I. <u>Type of object at head:</u>	7. <u>Type of object at body</u> :	
Column	above-ground tomb	13. Type of object at foot/base:
		base 🗌
obelisk		🔲 column
	🗌 comb grave	🗌 foot stone
Statuary	Cradle	obelisk
🔲 tablet stone	\square ledger stone (2)	
none	none	Anone
other:	other:	other:
2. Materials:	0 M	· · · · · · · · · · · · · · · · · · ·
	8. <u>Materials</u> :	14. <u>Materials</u> :
D brick	brick	🗌 brick
	concrete	concrete
field stone	🗌 field stone	🗍 field stone
🔲 granite	🗌 granite	granite
limestone	📈 limestone	
🕅 marble	marble	☐ marble
pottery	pottery	
white bronze (zinc)		pottery
winde bronze (zinc)	white bronze (zinc)	🛄 white bronze (zinc)
	boow	🔄 wood
wrought/cast iron	wrought/cast iron	wrought/cast iron
other:	other:	other:
3. <u>Condition</u> :	9. <u>Condition</u> :	15. <u>Condition:</u>
🔀 sound	sound	sound
Chipped		
Cracked/broken	Cracked/broken	
Crumbled/eroded		cracked/broken
	Crumbled/eroded	crumbled/eroded
		🔲 tilted
fallen	🔲 fallen	🗍 fallen
plant growth	🔀 plant growth	plant growth
other:	other:	other:
4. <u>Measurements</u> :		
	10. <u>Measurement:</u>	16. <u>Measurement:</u>
	Height 91" Jona	Height
vvlatn <u>H / / / / </u>	Width 30" wine	Width
Height $\frac{21}{12}$ Width $\frac{4712}{2}$ Depth $\frac{812}{2}$	Depth <u>On Aug</u>	Depth
5. Previous Repairs to Object:	11. Previous Repairs to Object:	17. Previous Repairs to Object:
repairs made with cement	repairs made with cement	
exterior iron bars added		repairs made with cement
	exterior iron bars added	exterior iron bars added
		none none
[] other:	🗌 other:	🗌 other:
For Official Use Only		

AHC Cemetery Number:

Not for Publication

Head of Object: 6. Inscription: Condition of text: Mint clear, but worn mostly legible traces only illegible/destroyed underground	Body of Object: 12. Inscription: Condition of text: mint clear, but worn mostly legible traces only illegible/destroyed underground		Foot of Object: 18. <u>Inscription</u> : Condition of text: mint clear, but worn mostly legible traces only illegible/destroyed underground	
<u>Transcribe all Text::</u> (Exactly as it appears on marker)	<u>Transcribe all Text::</u> (Exactly as it appears on marker)		<u>Transcribe all Text:</u> (Exactly as it appears on marker)	
WESLEY - PRESTON ANNIG REBERCA WESLEY JULY 5,1879 SEPT. 8, 1952	NO	NE	NIA	
ON BACK. Wesley-Preston				
Additional Description 19. <u>Signature of Stone Carvers/Marker M</u>	anula au	at a second second		
20. <u>Marker Designs</u> All-seeing Eye Anchor Cross Draped Heart Lamb	I Urn ar of David	City name, town it available): Angel Hand reaching down Masonic Weeping Willow	Bible Hand with finger point up Menorah	
21. Grave Articles: bedsteads bottles dolls/toys flowers lamps light bu pinwheels plastic none other:	l/plastic flowers llbs bottles	 ceramic objects flower pots/vases marbles plates 	 clocks jars medicine bottles sea shells 	
22. <u>Placement of Articles</u> : <u>N/17</u>				

23. Additional Information/Description:



468 S. Perry Street Montgomery, Alabama 36130-0900 Voice: (334)242-3184 Fax: (334)262-1083 www.preserveala.org

pil 68

5. Historic Cemetery Group Form

Fill out a group form for every visually distinct grouping of graves in the cemetery (i.e. family plot, military/religious/ethnic section)

Na Na	me of Cemetery: <u></u> me of Person filling out form:	e Mr thodist (<u>lemeting</u> Group Nur D Date:	nber: <u>a</u> 101210109
	YSICAL DESCRIPTION			
Ι.	Burials Grouped by:			
	🗌 Race 🔲 Religion 🕅 F	amily 🔲 Military 🔲 Oc	cupation 🔲 Fraternal Organizati	on 🔲 Socio-economics
	Other:			
2.	Grouping Indicated by: 🔲 Curbing 💢 Fence 🔲 Distinctive Markers 🗌 Other:			
3.	Enclosure Description: decorretive from fence - gate removed + leans against fence Marker Types: gate Says: R. Currengham			bans against fence
4.	<u>Marker Types</u> :		us gate suys	: Kilendinghum
	above-ground tomb	box tomb	🗌 column	comb grave
	coping/curbing/cradles	foot stone	headstone	🗌 ledger stone
	🔄 obelisk	🔲 rock cairn	🗌 statuary	tablet stone
	other:	······		
5.	Marker Materials:			
	🗌 brick		field stone	🗌 granite
	limestone	🕅 marble	pottery	sandstone
	🔲 slate	🔲 white bronze (zinc)	wood	wrought/cast iron
	🗌 other:			
6.	<u>Marker Designs:</u>			
	All-seeing Eye	Anchor	🗌 Angel	Bible
	Cross	🗌 Draped Urn	Hand reaching down	
	☐ Hand w/finger pointed up	🗌 Heart	🗍 Lamb	Masonic
	🗌 Menorah	Sleeping Child	Star/ Star of David	Weeping Willow
	Other:	cound un		·····
7.	Grave Articles:			
	🔄 bedsteads	bottles	ceramic objects	🔲 clocks
	dolls/toys	flowers/plastic flowers	flower pots/vases	🔲 jars
	🗌 lamps	🔄 light bulbs	marbles	medicine bottles
	pinwheels	inilk jugs/plastic bottles	plates	sea shells
-		[]] other:		
8.	Placement of Articles:		······	· · · · · · · · · · · · · · · · · · ·
9.	9. Ornamental Plantings/Historic Vegetation: May have been vines allowed fear			
<u>A</u> c	ditional Description:	J		

Historic Cemetery Group Survey Form—Page 2

. .

.

Sketch a map of the visually distinct grouping of burials. Label roads and other features. Draw an arrow indicating north. See back of Map Form for the most popular symbols.

	$\rightarrow N$
$\omega \omega \omega \delta e \delta$	an a
· · · · · · · · · · · · · · · · · · ·	· · · · · · · · · ·
hossion metale ad	
ىكى ئىرىسىيەت بىرى يەت بەت بەت بەت بەت بەت بەت بەت بەت بەت ب	an a
· · · · · · · · · · · · · · · · · · ·	
· · · · · · · · · · · · · · · · · · ·	
	· · · · · · · · · · · · · · · · · · ·
	· · ·
······································	· · · · /· /· · ·
· · · · · · · · · · · · · · · · · · ·	
· · · · · · · · · · · · · · · · · · ·	
	And the second
······································	vite estadore
ى ى 	Lanshere
	. aquinst fere
	·) - • • • • • • •
· · · · · · · · · · · · · · · · · · ·	
······································	A set of C.2. The experimentation of all states and the set of C.4. The set of Markov and Mar Markov and Markov and Markov And Markov and M Markov and Markov and Markov And Markov and
· · · · · · · · · · · · · · · · · · ·	• • • • • • • • •
• • • • • • • • • • • • • • • • • • • •	
· · · · · · · · · · · · · · · · · · ·	• • • • • • • • •
· · · · · · · · · · · · · · · · · · ·	• • • • • • • • • •
· · · · · · · · · · · · · · · · · · ·	
· · · · · · · · · · · · · · · · · · ·	· · · · · · · · · ·
• • • • • • • • • • • • • • • • • • • •	
· · · · · · · · · · · · · · · · · · ·	
· · · · · · · · · · · · · · · · · · ·	
· · · · · · · · · · · · · · · · · · ·	
· · · · · · · · · · · · · · · · · · ·	





468 S. Perry Street Montgomery, Alabama 36130-0900 Voice: (334)242-3184 Fax: (334)262-1083 www.preserveala.org

4. Historic Cemetery Object Form

Fill out one object form for each burial in the cemetery OR fill out a few forms for significant grave markers.

Name of Cemetery: <u>Pineuxille</u> Date: <u>Jopupp</u>	Melhod St Cornetras	Object Number:
Head of Object:	Body of Object:	Foot/Base of Object:
1. <u>Type of object at head</u> :	7. <u>Type of object at body</u> :	13. Type of object at foot/base:
	above-ground tomb	base
	box tomb	Column
obelisk	Comb grave	foot stone
statuary	Cradle	🔄 obelisk
🔲 tablet stone	🔄 ledger stone	🗍 statuary
none	none none	none
other:	[_] other:	A other: bask + table
2. <u>Materials</u> :	8. <u>Materials</u> :	14. <u>Materials</u> :
🗌 brick	🗌 brick	🗌 brick
🗌 concrete	Concrete	
🗌 field stone	🗌 field stone	🗍 field stone
🔄 granite	granite	granite
🗍 limestone	☐ limestone	
🕅 marble	🕅 marble	marble
pottery	pottery	pottery
white bronze (zinc)	white bronze (zinc)	white bronze (zinc)
wrought/cast iron	wrought/cast iron	wrought/cast iron
other:	other:	
		[] other:
3. <u>Condition</u> :	9. <u>Condition:</u>	15. <u>Condition:</u>
sound	sound	sound
Chipped	Chipped	Chipped
C cracked/broken	Chipped Cracked/broken	
	crumbled/eroded	Cracked/broken
		crumbled/eroded
∏ fallen	X tilted	L tilted
	[]] fallen	[] fallen
plant growth	plant growth	Plant growth
other:	🚺 other:	other:
4. Measurements:	10. <u>Measurement:</u>	I.C. Maaauraan
Height 26"		16. <u>Measurement:</u>
Width 20"	Height <u>72'' long</u> Width <u>30''</u>	Height 18"
		Width 12
Depth <u> </u>	Depth 12" doop	Depth
5. Previous Repairs to Object:	11. Previous Repairs to Object:	17. Previous Repairs to Object:
repairs made with cement	repairs made with cement	repairs made with cement
exterior iron bars added	exterior iron bars added	
∑ none	Language and the second s	exterior iron bars added
other:		none
	other:	other:
For Official Use Only		

AHC Cemetery Number: _ ____ Not for Publication

• •

Head of Object: 6. <u>Inscription:</u> Condition of text: mint clear, but worn mostly legible traces only illegible/destroyed underground	Body of C 12. <u>Inscripti</u> Condition of mint clear, bu mostly k traces o illegible/ undergro	on: if text: egible nly destroyed	Foot of Object: 18. Inscription: Condition of text: mint clear, but worn mostly legible traces only illegible/destroyed underground
<u>Transcribe all Text::</u> (Exactly as it appears on marker)	<u>Transcribe</u> (Exactly as i	all Text:: t appears on marker)	<u>Transcribe all Text:</u> (Exactly as it appears on marker)
SACRED			
to the memory of	N)F	7	R.D.
RICHARD DICRINSON			
Oct. 12, 1782?			
noved to Alavana in 1821			
and died Dreile, 869			
Joh lost and gone before			
the memory of the just is blessed	4		
Additional Description			
19. <u>Signature of Stone Carvers/Marker M</u>	<u>anufacturer (Spe</u>	<u>cify name, town if available):</u>	NA
20. <u>Marker Designs</u> All-seeing Eye Anchor Cross Draped Heart Lamb Sleeping Child Star/ St Other: Other:		 Angel Hand reaching down Masonic Weeping Willow 	 Bible Hand with finger point up Menorah
21. Grave Articles: bedsteads bottles dolls/toys flowers lamps light but pinwheels plastic none other:	bottles	 ceramic objects flower pots/vases marbles plates 	 □ clocks □ jars □ medicine bottles □ sea shells
22. Placement of Articles: at blast of marker on east, burged			
23. Additional Information/Description:			

picture available

